

## Areas of Opportunity - Transit Accessibility Project





## PURPOSE

To empower the City of Birmingham and its partner agencies with new strategies, community energy, and implementable projects that leverage public and private investment, bringing new hope and renewal to communities that have faced poverty and decline for far too long.






# **ALTERNATIVES AND PARTNERSHIPS**

Prepare alternatives considering six strategies to holistically address poverty.

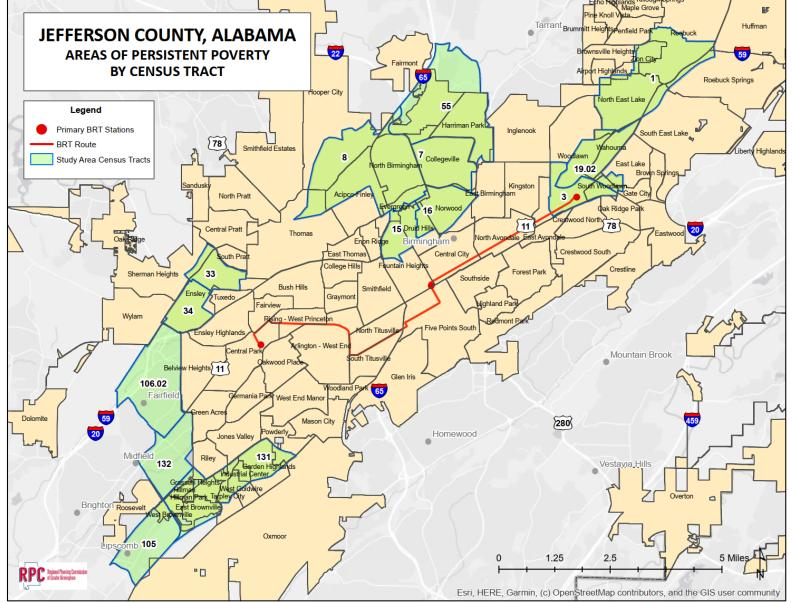
- Economic Development
- Community Advocacy
- Affordable Housing
- Quality of Life
- Multi-modal Connections
- Transit







#### **STUDY AREA**







## **PROJECT TIMELINE**

Project will be performed in 3 stages



6 - 8 months

Stage 2\* – Alternatives and Partnerships

6 – 8 months

Stage 3\* – Implementation Initiatives

3 - 5 months

RPC Regional Planning Commission of Greater Birmingham Full Project Timeline 18 months

\* Public and Stakeholder Engagement will be continuous over the course of the project



# **PROJECT DELIVERABLES**

- Identify challenges for areas of persistent poverty
- Evaluate existing transit services
- Review existing and future conditions for multi-modal transportation
- Offer land use, equitability, accessibility and sustainability recommendations
- Develop transit alternatives
- Support RPCGB, BJCTA and the cities of Birmingham, Fairfield, Midfield, and Lipscomb to take maximum advantage of grant opportunities





## **COMMUNITY CONNECTIONS**

Community Connections are the Key! WHO ARE WE MISSING?













# **CURRENT INITATIVES**

Region	Birmingham-wide	Community / Neighborhood
<ul> <li>Safe Streets and Roads for All (SS4A)</li> <li>Regional Transportation Plan</li> </ul>	<ul> <li>Imagine Birmingham (2013 Comp Plan)</li> <li>Prosper Initiative</li> <li>Reconnecting Communities Grant / Transit Capital Investment Plan</li> </ul>	<ul> <li>North Birmingham Framework Plan</li> <li>Eastern Area Framework Plan</li> <li>Western Area Framework Plan</li> <li>City Center Master Plan</li> </ul>





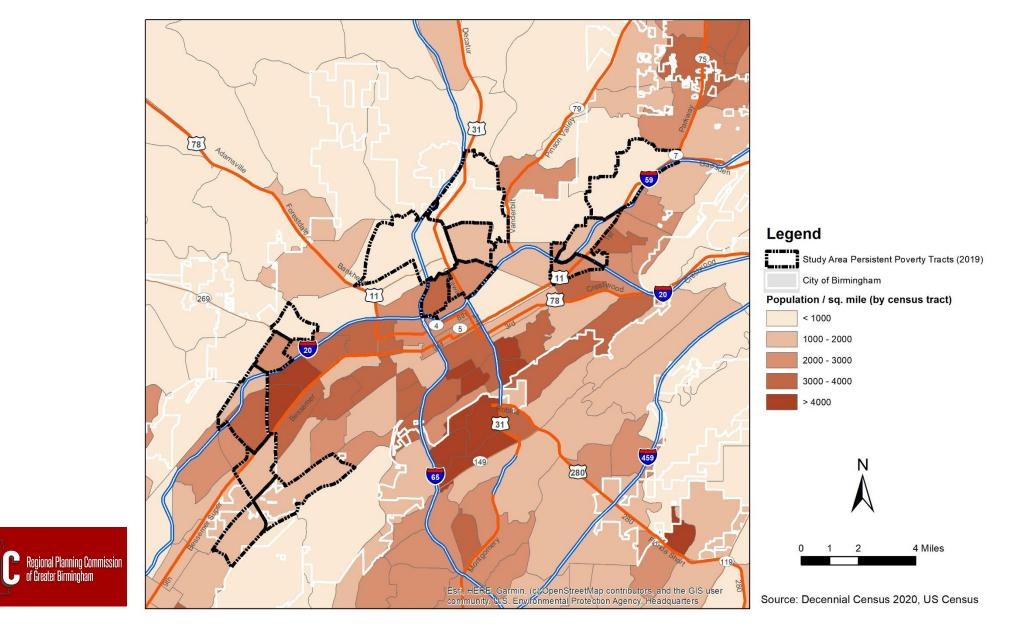


#### **EXSISTING CONDITIONS**



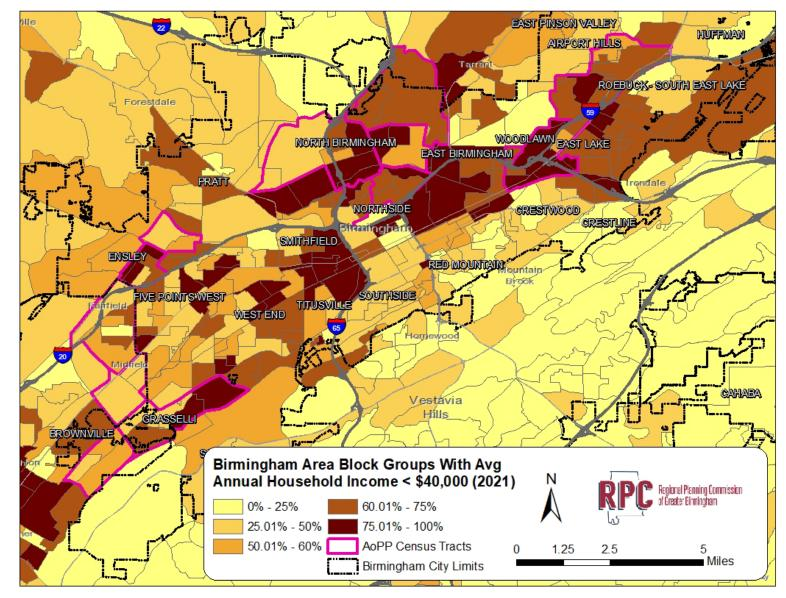


## **POPULATION DENSITY**





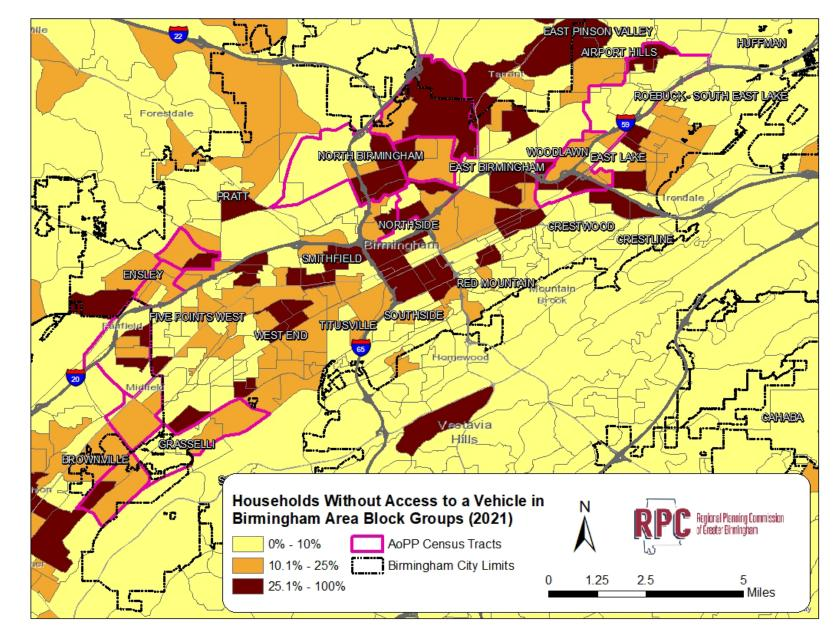
#### **AVERAGE HOUSEHOLD SALARY**



RPC Regional Planning Commission of Greater Birmingham



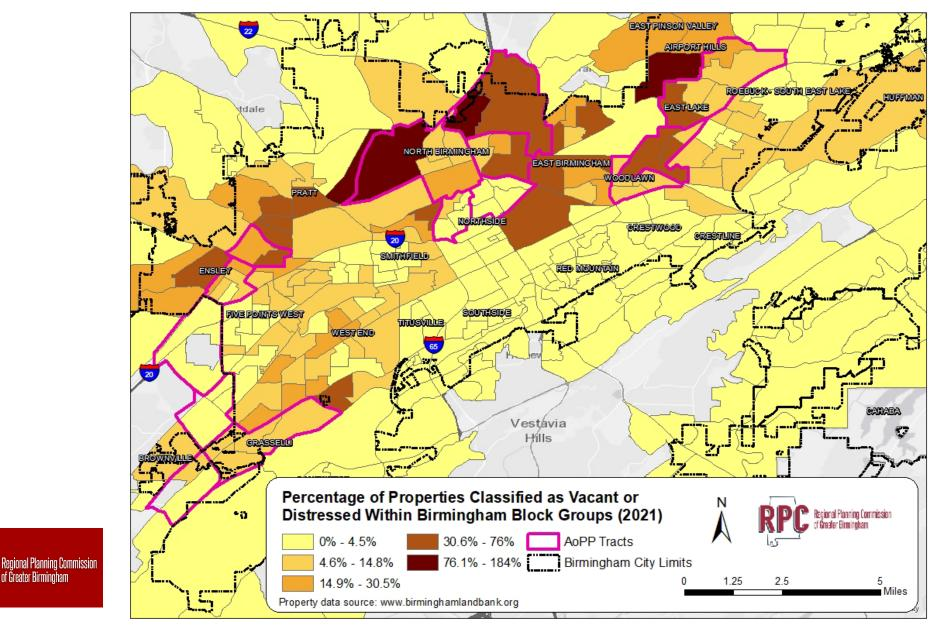
## **HOUSEHOLDS WITHOUT VEHICLE ACCESS**







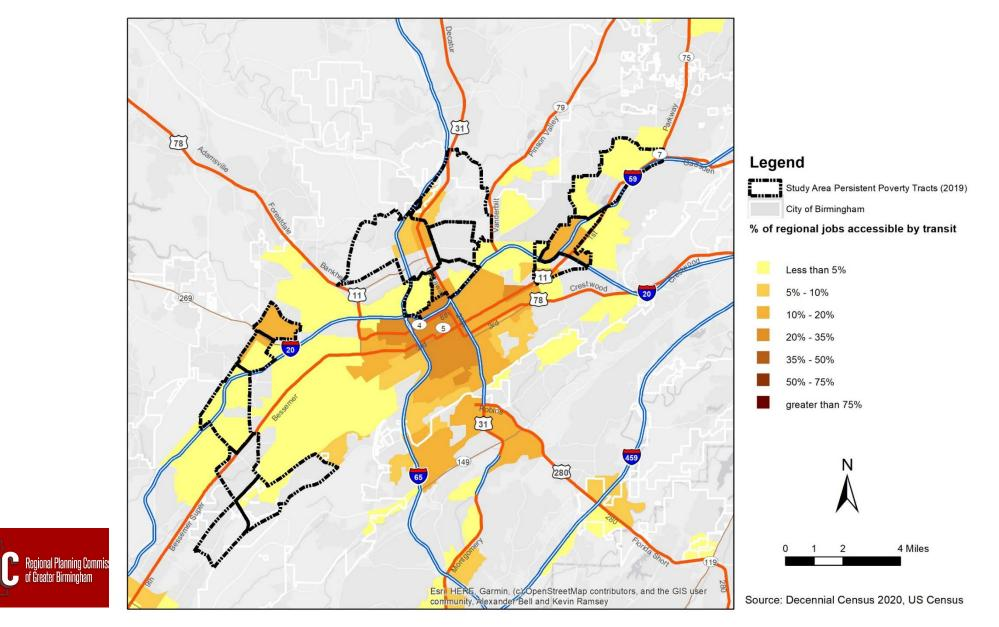
## **VACANT OR DISTRESSED HOMES**



of Greater Birmingham



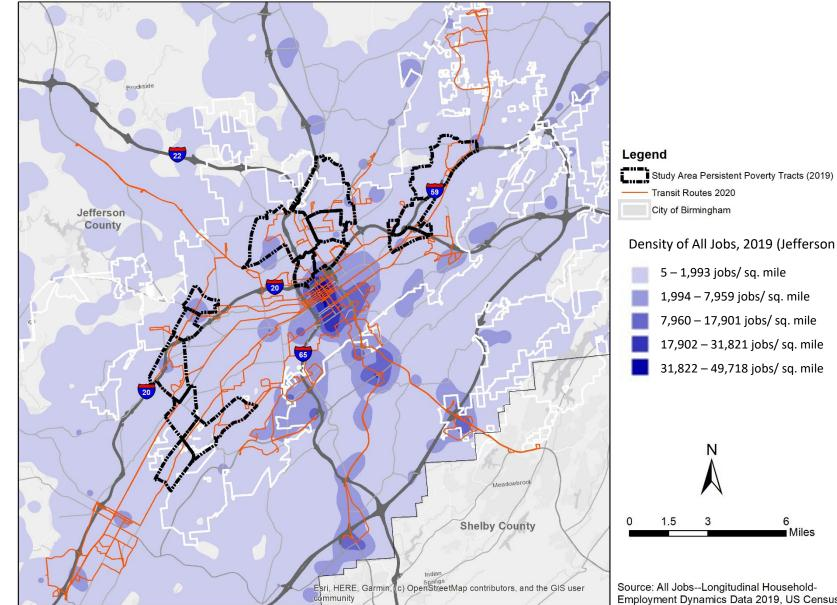
## **EMPLOYMENT ACCESSIBLE BY TRANSIT**





## **EMPLOYMENT DENSITY**

Regional Planning Commission of Greater Birmingham



Transit Routes 2020 City of Birmingham Density of All Jobs, 2019 (Jefferson County) 5 – 1,993 jobs/ sq. mile 1,994 – 7,959 jobs/ sq. mile 7,960 – 17,901 jobs/ sq. mile 17,902 – 31,821 jobs/ sq. mile



N



# **AVAILABLE TRANSIT OPTIONS**

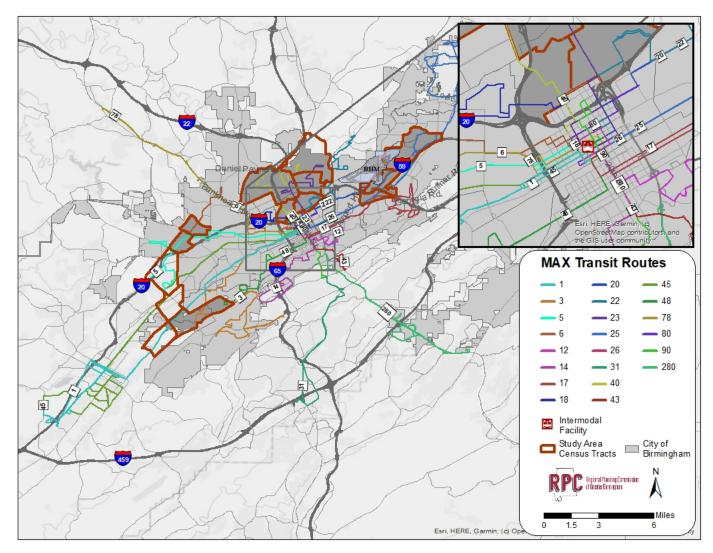
#### BJCTA

- 21 Fixed Routes
- Paratransit
- Birmingham Express (BRT)

#### Via

- Microtransit (on demand)









# **OTHER TRANSPORTATION**

- Micromobility
  - ➤ E-Bikes
  - Scooters
- Roadways
- Items that Prohibit or Promote Transportation Access
  - ≻ I 65
  - > Airport
  - Railroad





## **PROJECT TEAM**

- Whitman, Requardt & Associates Atlanta and Baltimore
- Dynamic Civil Solutions, Inc. Birmingham
- Creative Directions, Inc. Birmingham
- Johnson Management Group Birmingham



Jim Ritchey WRA



**WRA** 

Monica **Tim Preece** White - Mark **WRA** 



Andrea Trabelsi WRA







Bolaji Kukoyi Jana White Valton Johnson Dynamic Civil Solutions Creative Directions Johnson Management Group





# **THANK YOU**





media, marketing & public relations



